ECORAD 2008 - International Conference on Radioecology & Environmental Radioactivity, 15-20 June 2008, Bergen, Norway



ASSIMILATION TECHNIQUES IN CONSEQUENCE ASSESMENT OF ACCIDENTAL RADIOACTIVITY RELEASES - THE WAY FOR INCREASE OF RELIABILITY OF PREDICTIONS



Petr Pecha¹, Radek Hofman¹ and Petr Kuča²

¹Institute of Information Theory and Automation, Academy of Sciences of the Czech Republic

²National Radiation Protection Institute of the Czech Republic

Motivation

The main objective of the grant project actually studied in the IITA is advancement, implementation and testing of broad palette of assimilation techniques. Results are already available for application from pure interpolation methods over empirical method of successive corrections up to the statistically constant method of optimal interpolation (OI). First results related to the advanced statistical methods taking into account time evolution of model error covariance structure are published in [4]. The assimilation subsystem is online connected to ORACLE database with direct access to short-term meteorological forecast and radiation measurements from EWS. There are three main sources of information that are optimally blended together during assimilation objective analysis:

Implemented statistical assimilation techniques have been so far tested using artificial measurements usually simulated by the same environmental model (sometimes the procedure is called *twin experiment*). We suppose that now is time to clarify the problem which data can be provided by existing Radiation Monitoring Network (RMN) of the Czech Republic for data assimilation procedures.

Though the model requirements so far exceed possibilities of monitoring in the Czech Republic, the cooperation between modellers and monitoring has growing importance. That is the main reason why assim-

Additional RMN components activated during emergency

Airborne mobile groups Composed of 2 units, one of SÚRO (supported by the helicopter provided by Army or Police) and one of the Czech Army, operating on-call, available in approx. 12-hours stand-bye.



passage aimed to quick monitoring of large affected areas. The results are available approx. few hours after return from the flight in the form of overview maps.



- Physical knowledge embodied into the model
- Expert judgement related to model and scenario uncertainties

• Measurements incoming from terrain

ilation subsystem of the HARP code is developed in cooperation with National Radiation Protection Institute (NRPI) which is administrator of RMN. Among other things the assimilation requirements should be reflected in the future architecture design and development of the Czech RMN. Selected components of the RMN which could be exploited in data assimilation are described below.

Figure 5. Aerial monitoring. The units are expected to operate after the cloud

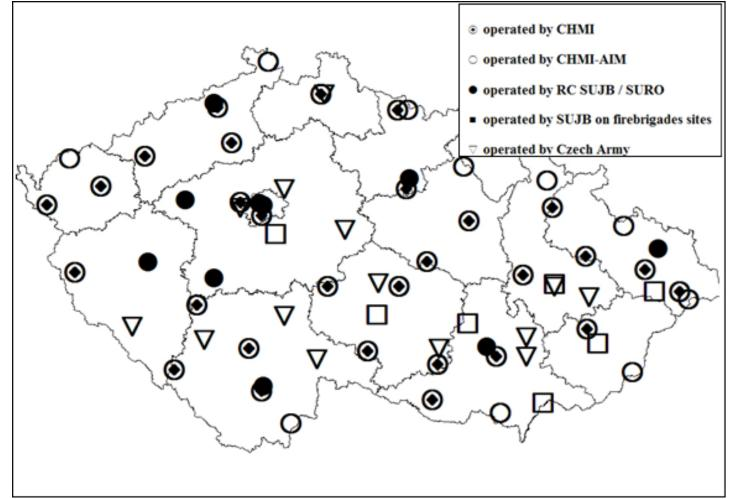
Figure 6. Aerial monitoring.

Water contamination monitoring points for periodical sampling analysis of both surface and drinking water.

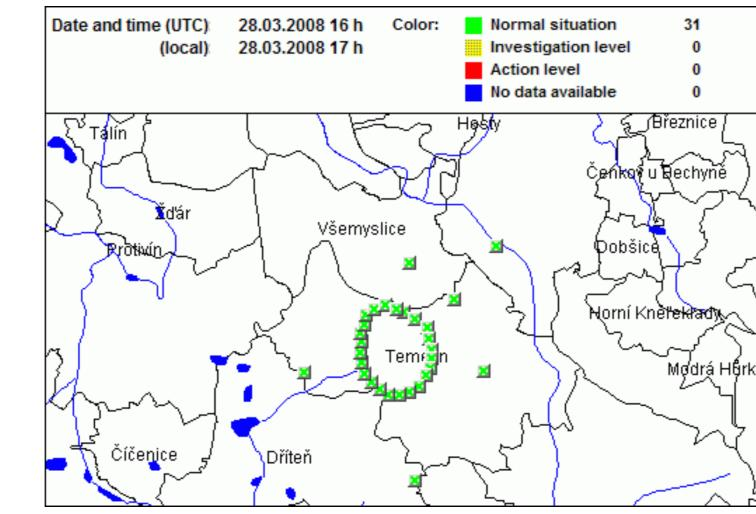
Radiation Monitoring Network of the Czech Republic (RMN)

Early Warning Network (EWN)

Territorial Network consists of 54 measuring point equipped by dose-rate meters (5 stations with additional scintillation spectrometers) positioned 1m above ground level, working in 10-minutes integration intervals, transferring data into the central database each 10 minutes (16 stations) resp. each hour/30 minutes (38 stations - normal/emergency situation).



Teledosimetric systems of NPPs consist of two circles. The inner circle is positioned on the NPP fence. 27 stations 2,5m above ground for NPP Dukovany (EDU) and 24 stations 1,5m above ground for NPP Temelín (ETE). The outer circle consists of 8 stations 2,5m above ground for EDU and 7 stations 3m above ground for ETE. The dose-rate data are transfered each 4 minutes. ETE configuration see in the Fig. 2.



Example of assimilation scenario with local rain

Hypothetical one-hour release of total activity 1.32E + 12 Bq of radionuclide ${}^{137}Cs$ from NPP is simulated. Release height is 45 meters, atmospheric stability category is D according to Pasquill, short-term meteorological data extracted from ALADIN format is provided by the Czech meteorological service.

Table 1. (a) measurement point No.; (b) activity deposition before DA $[Bq.m^{-2}]$; (c) measured value $[Bq.m^{-2}]$; (d) assimilated value $[Bq.m^{-2}]$

(a)	(b)	(c)	(d)
1	1.92E + 01	6.63E+02	2.05E+01
2	7.27E + 01	4.53E + 02	7.27E + 01
3	3.04E + 01	4.89E + 02	3.04E + 01
4	4.23E + 00	3.62E + 02	1.19E+01

The following assimilation scenario is formulated: Segmented Gaussian plume model (SGPM) predicts deposition of ${}^{137}Cs$ on the terrain just at a moment when the radioactive plume is gone. Let calculated deposition is forecasted by state vector of background field values \boldsymbol{x}_f of dimension n (number of points of calculation polar grid). Let vector \boldsymbol{y} of available measurements (incoming just at t_{gone}) has dimension $p \ll n$. The aim is to assimilate observations with the model prediction using Optimal interpolation method (OI) of objective analysis, see [5]. The resulting analysis vector \boldsymbol{x}_a of dimension n is found by means of weight matrix \boldsymbol{W} , which is determined on the basis of minimization the analysis error covariance, as:

 $\boldsymbol{x}_a = \boldsymbol{x}_f + \boldsymbol{W}(\boldsymbol{y} - \boldsymbol{H}\boldsymbol{x}_f) \tag{1}$

Form of weight matrix \boldsymbol{W} results from least squares analysis:

 $\boldsymbol{W} = \boldsymbol{B}\boldsymbol{H}^T (\boldsymbol{H}\boldsymbol{B}\boldsymbol{H}^T + \boldsymbol{R})^{-1}$ (2)

Matrices \boldsymbol{B} and \boldsymbol{R} are covariance matrices of the model errors and measurement errors and H is matrix of linearized observation operator which evaluates model value in measurements positions. For research purposes we have considered for this example only one random input model parameter: local rain between hour 5-6 of the plume spreading with uniform distribution of rain intensity within interval $[0; 2 \cdot v^{nom}];$ $v^{nom} = 3mm \cdot hour^{-1}$. Four measurements are simulated according to Table 1. Both the leftmost measurements No. 2 and 3 in Fig. 7 lie outside of the rain zone. Then, the sample model error covariances are always zero there (physical knowledge is reflected) and model prediction in this points is not modified after assimilation, see [7]. The same physical principle explains the substantial activity decrease behind the rain zone.

Figure 1. Configuration of territorial network of the EWN.

Figure 2. Inner (on fence - 24 stations) and outer (7 stations) circles of TDS Temelín.

ThermoLuminiscent Dosimetry Network (TLD)

Territorial TLD Network consists of 185 measuring points, approx. 2/3 of the them positioned in open space 1m above ground level, 1/3 in buildings in the same locations, TL-dosemeters exchange period in normal situation is 3 months, in emergency situation can be shortened significantly. The results are available after a few days after exchange (delay due to necessary time to deliver the TLD to the central laboratory for measurement and for processing the results).

Local TLD Networks around NPPs Two networks for each NPP, one operated by RC SÚJB/SÚRO, EDU 12 measuring points (positioned 3m above the ground level), ETE 9 measuring points, one operated by NPP operator, approx. 35 measuring points for each NPP (positioned 3m above the ground level). Exchange period is the same as in case of Ter-

ritorial TLD Network.

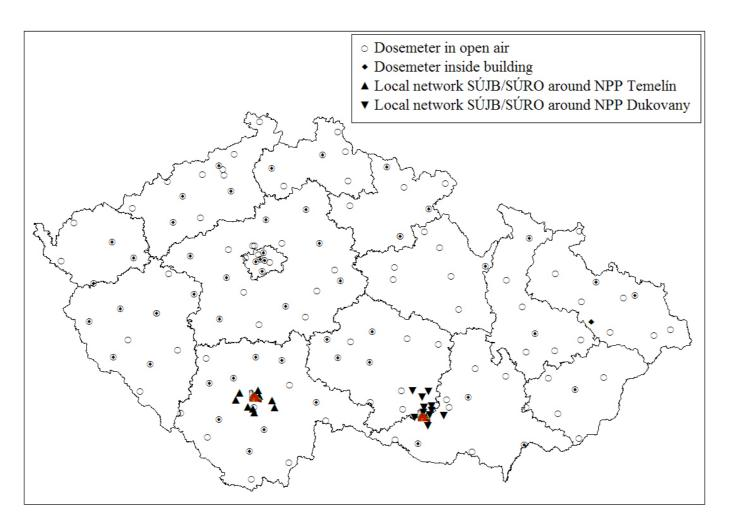


Figure 3. Configuration of Thermoluminiscent Dosimetry Network of the Czech Republic

Other permanent components of RMN

Conclusion: Statistical assimilation techniques preserve physical knowledge of the model.

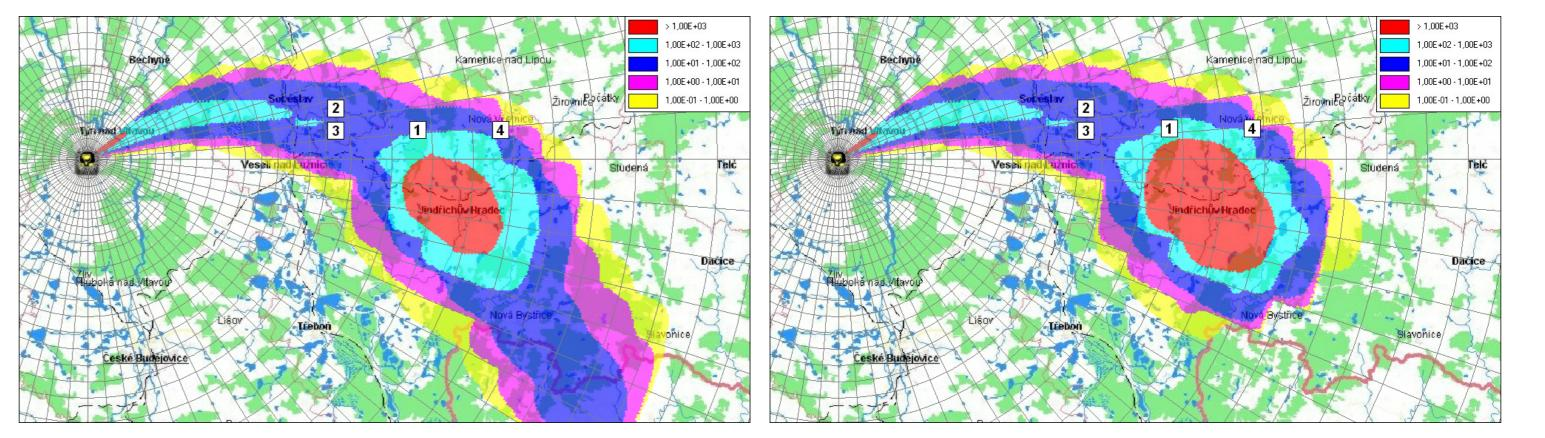


Figure 7. Activity of ${}^{137}Cs$ [$Bq.m^{-2}$] deposited on terrain, local rain between hours 5 and 6 after the release start. 4 measurements (white squares). Left: Before assimilation, deterministic calculation with fixed rain intensity $v^{nom} = 3mm \cdot hour^{-1}$; Right: After the assimilation, sample covariance matrix **B** was constructed via M-C simulation with the only random variable v from uniform distribution $U(0; 2 \cdot v^{nom})$.

Acknowledgment

This work is part of the grant project GAČR No. 102/07/1596, which is funded by Grant Agency of the Czech Republic. A lot of useful knowledge has been also acquired during RODOS customization procedure for the Czech territory. This research has been supported by the grant of the State Office for Nuclear Safety, project for research and development No. 2/2008.

Food contaminationmonitoring points(FCMP)for periodical sampling and analysis offoodstuffs and feedstuffs.

Air contamination monitoring points (ACMP) with aerosol and fallout sampling equipment, laboratory $\alpha/\beta/\gamma$ -spectrometry.

Mobile Groups (ground based) composed of together 36 units operating on-call, half of them available in 2-hours stand-bye (plus time necessary for driving to the emergency area), expected to operate after the cloud passage. Are aimed to detail monitoring of dose-rate and activity of radionuclides in the affected area (in situ). Quicker response is expected for mobile group of each NPP. Mobile groups are equipped by a dose-rate/dose meters, monitoring on-the-way on selected routes, storing measured dose-rate values together with the coordinates and date/time information into a on-board computer, transferring data into central database after return from the route to a local base, results available in the form of overview maps and tables.



Figure 4. International excercise of the mobile group: Czech participation in ISIS 2007, Austria.

References

- [1] P. Astrup, C. Turcanu, R.O.Puch, C. Rojas-Palma, and T. Mikkelsen. Data assimilation in the early phase: Kalman filtering RIMPUFF. Riso NL, Riso-R-1466(EN), 2004.
- [2] M. Drews, B. Lauritzen, and H. Madsen. Analysis of the kalman filter based method for on-line estimation of atmospheric dispersion parameters using radiation monitoring data. *Rad. Prot. Dosim*, 113, 2005.
- [3] F. Gering, W. Weiss, E. Wirth, R. Stapel, P. Jacob, H. Mller, and G. Prhl. Assessment of evaluation of the radiological situation in the late phase of a nuclear accident. *Rad. Prot. Dosim*, 109, 2004.
- [4] R. Hofman and P. Pecha. Data assimilation of model predictions of long-time evolution of ¹³⁷Cs deposition on terrain. In 2008 IEEE International Geoscience & Remote Sensing Symposium July 6-11, 2008, Boston, Massachusetts, U.S.A.
- [5] E. Kalnay. Atmospheric modeling, data assimilation and predictability. Cambridge Univ. Press, Cambridge, 2003.
- [6] P. Kuča, J. Matzner, V. Starostová, and I. Češpírová. Radiation monitoring network transmition of data and information. XXVI. Radiation Protection Days, 1-5.11.2004 Luhačovice, CZ.
- [7] P. Pecha and R. Hofman. Integration of data assimilation subsystem into environmental model of harmful substances propagation. In *Harmo11 - 11th Internal Conf. Cambridge*. 2007.
- [8] Petr Pecha, Radek Hofman, and Emilie Pechová. Training simulator for analysis of environmental consequences of accidental radioactivity releases. In 6th EUROSIM Congress on Modelling and Simulation, Ljubljana, Slovenia. 2007.
- [9] I. Češpírová, P. Kuča, and V. Starostová. Mobile groups equipment. XXVI. Rad. Protect. Days, 1-5.11.2004 Luhačovice, CZ.